Sustainable Transport Corridors Emerging Preferred Routes

Public Consultation June 2022





Tionscadal Éireann Project Ireland 2040



BusConnects Cork Sustainable Transport Corridors Public Consultation Launch


Presented by Anne Graham, Chief Executive and


Con Kehely, Head of BusConnects Regional Cities

National Transport Authority (NTA)

What is BusConnects Cork

- BusConnects Cork is a €600 million investment in Cork's sustainable transport system, to be implemented by 2030 under the Government's National Development Plan
- Its objective is to transform the bus system to make it more useful to more people and, in parallel, deliver safe cycling facilities on key corridors
- BusConnects Cork is a central part of the Cork Metropolitan Area Transport Strategy (CMATS), which set out an ambitious vision to deliver an integrated and sustainable transport system for the region.
- CMATS incorporates an enhanced commuter rail system (Cork Commuter Rail Programme), a new east-west light rail line (Luas Cork) and a transformed bus system (BusConnects Cork) inclusive of safe cycling facilities.
- Together with the other elements of CMATS, BusConnects Cork will enable Cork to become an even more dynamic, connected and internationally competitive city



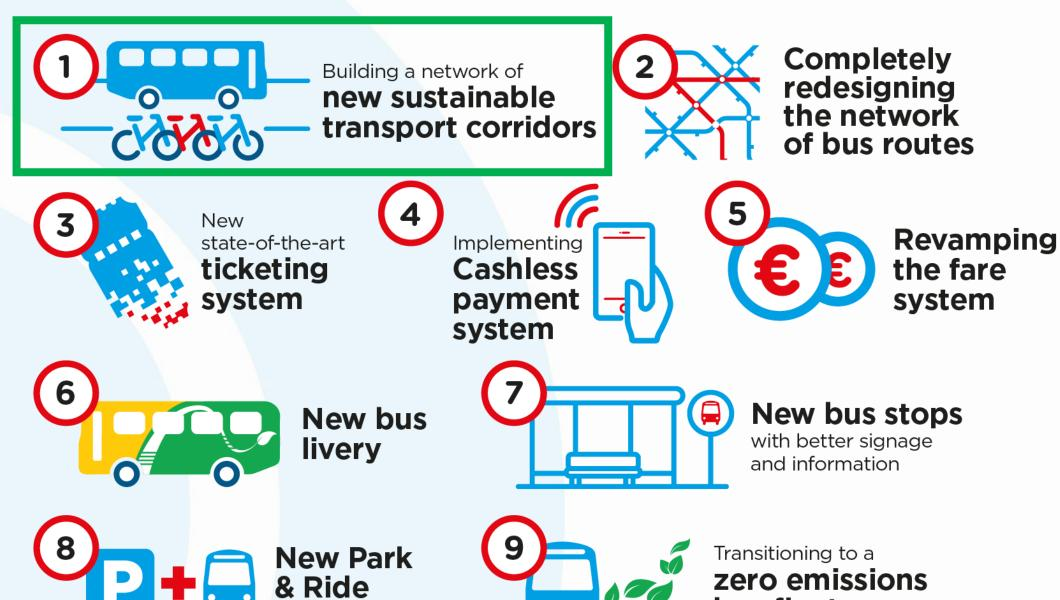






- National Development Plan 2021-2030
- Climate Action Plan 2021
- National Planning Framework 2040
- National Sustainable Mobility Policy
- Connecting Ireland

BusConnects Cork aims to overhaul the current transport system in the Cork Metropolitan Area through:



sites in key locations

bus fleet

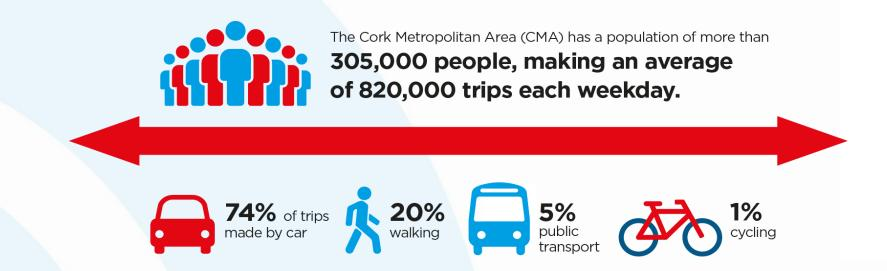
Why do we need BusConnects Cork

- To enable Cork to grow by 50-60% by 2040, the city needs more transport which needs to be focused on public transport, cycling and walking
- To enhance the vibrancy and attractiveness of Cork for business, tourism, education and employment;
- To support the City's status on the international stage as an attractive, modern, dynamic and connected city;
- To improve the speed, reliability, punctuality and overall attractiveness of the bus system; and
- To provide safe, segregated cycling facilities on key cycling arteries across the city.

Cork - A Climate Neutral City by 2030

- The European Commission has selected Cork to become one of Europe's first climate neutral cities by 2030.
- Under the EU's Cities Mission programme, Cork is now identified as one of 100 cities who will lead the way on climate action and smart cities across Europe.
- The objectives of the EU programme are to achieve 100 climate-neutral and smart European cities by 2030 and to ensure these cities act as testbeds for innovation in climate action enabling all European cities to follow suit by 2050.
- Given the significance of the transport sector in relation to climate change, reducing transport emissions will be a key component in achieving that vision for Cork by 2030
- Through enabling more people to use public transport, cycling and walking, the development and delivery of BusConnects Cork will be essential to achieve that climate neutral city ambition

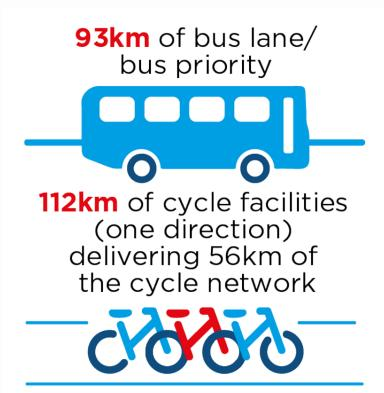
What is the current situation in Cork?



- New Bus Network Following two rounds of public consultation during 2021, a New Bus Network for Cork was published earlier this month. This will now proceed to implementation during 2023/2024
- Fully electric zero-emissions bus fleet transition has already started and the delivery of the first fully electric buses for Cork is due in 2023
- Bus Livery and Stops new bus livery (exterior of bus) and bus stop designs has been introduced to better integrate the State provided bus services
- Ticketing and Fares new ticketing system that will accept debit/credit cards is under development

What are we publishing today BusConnects Cork – Sustainable Transport Corridors

- We are publishing details of the 12 proposed Sustainable
 Transport Corridors, each designed with the aim of making the
 bus system operate more efficiently and to encourage more
 people to cycle by enhancing infrastructure, in addition to
 providing local streetscape enhancements wherever feasible.
- Currently, there are only 14 km of bus lanes provided in Cork.
 Under the proposed sustainable transport corridors, there will be approximately 93 km of bus lanes or other bus priority in addition to 112 km of cycle facilities (one direction) delivering 56 km of the Cork cycle network.
- A public consultation now commences in relation to those corridors, which will allow feedback and dialogue regarding the proposals.
- We will be engaging extensively with communities and residents along the corridors over the coming months and anticipate that changes to some of the corridor designs will emerge from those interactions.



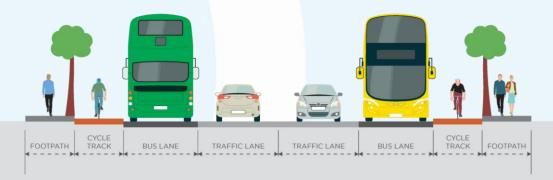
What a Sustainable Transport Corridor looks like & can deliver?

Along these Sustainable Transport Corridors, we will enhance the streetscape and deliver the bus lanes / bus priority that are needed to make the bus system operate efficiently, reliably and punctually, together with the cycling arrangements required to ensure safe, segregated facilities for cyclists.

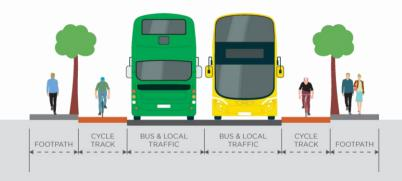
On some routes, separate bus lanes will be developed to ensure buses are not caught up in general traffic congestion. On other routes, it won't be feasible to provide separate bus lanes and alternative solutions such as the removal of through traffic, leaving only local traffic, public transport and cyclists, will be proposed.

Along all of these corridors, we intend to provide segregated cycle tracks in each direction, separated, as far as practicable, from general traffic. In areas where this may prove difficult to achieve, we intend to provide offline cycle tracks, where a cycle track will divert off the Sustainable Transport Corridor.

Layout with Separate Bus Lanes



Layout with Bus and Local Traffic Only



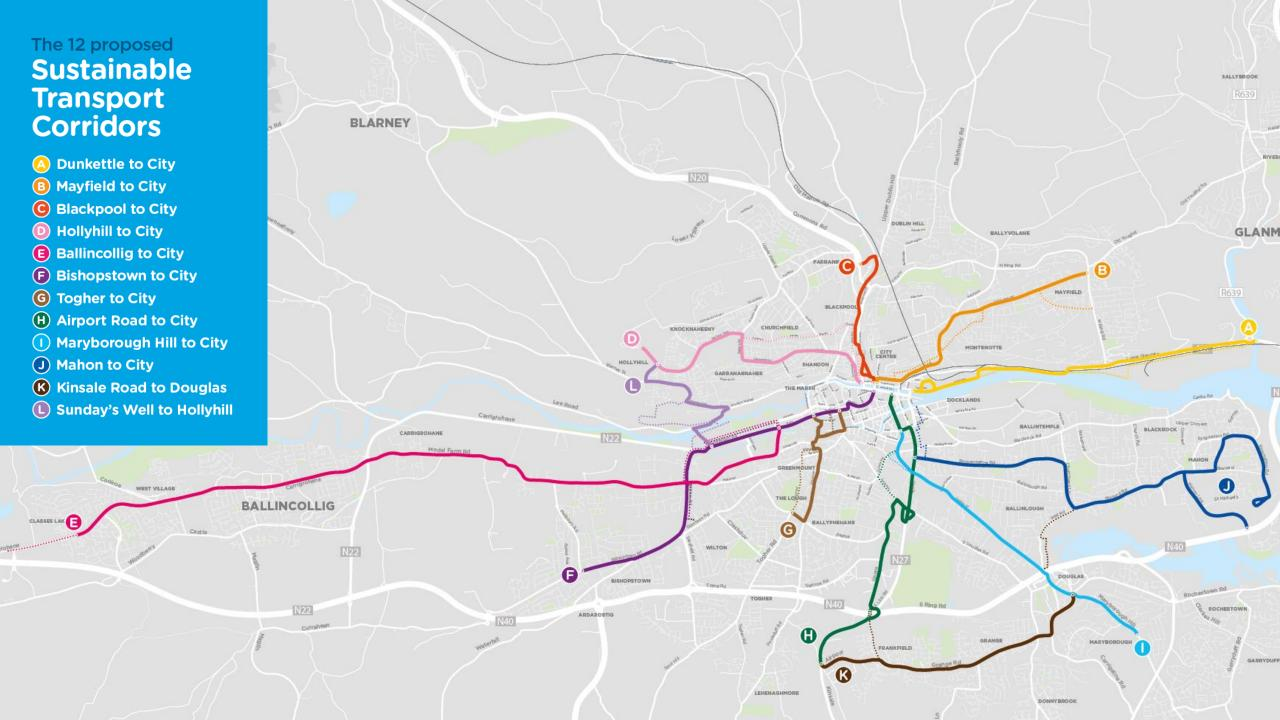
Potential Challenges

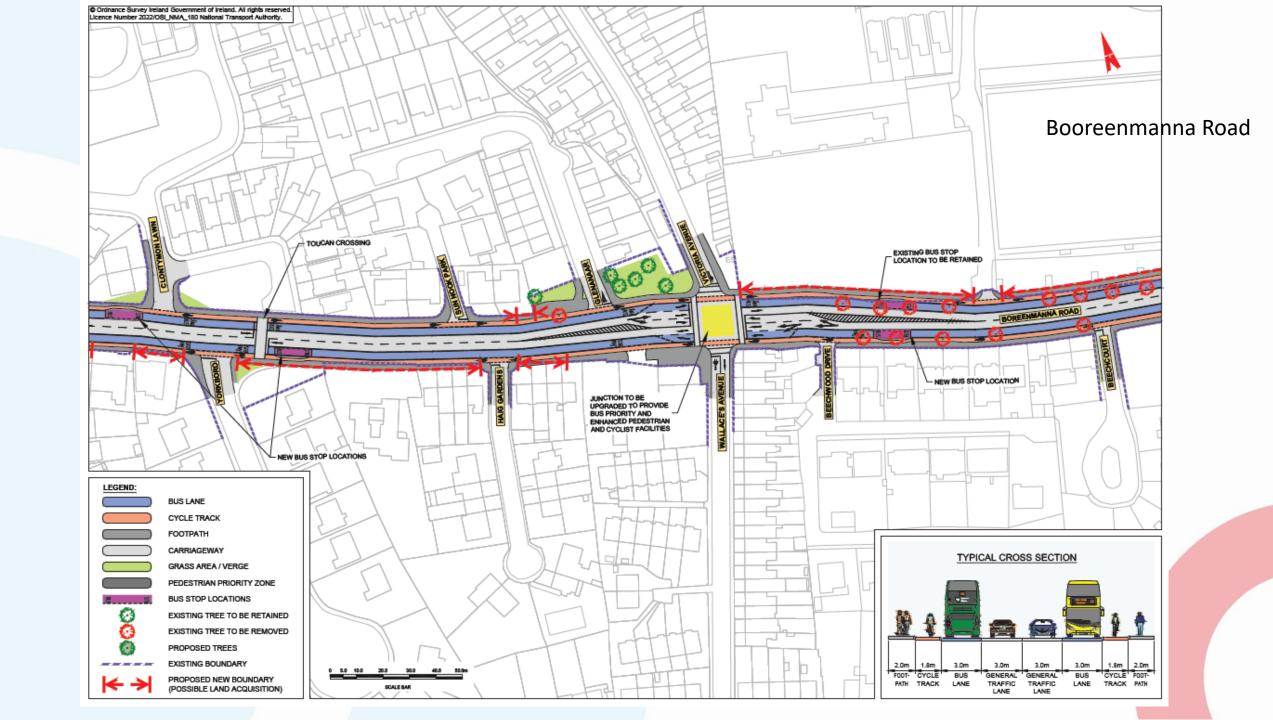
Removing buses from general traffic congestion and delivering safe cycling facilities through many of Cork's narrow streets will be difficult, with some of those challenges set out below. In all cases, appropriate mitigation measures will be put in place.

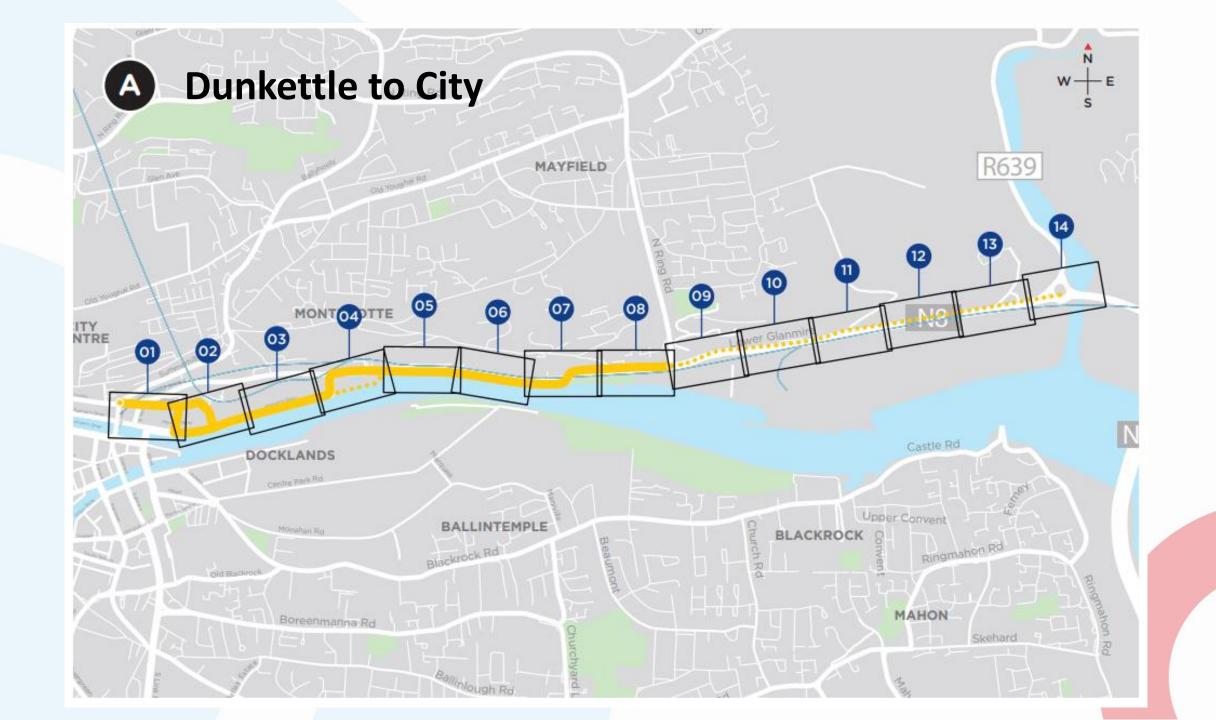
Challenges	Mitigation Measures	
There will be acquisition of	Pay compensation for the portion of gardens/land; ensure new landscaping, full	
parts of land in front of	replanting in the garden, build new walls, new fencing and gates.	
properties, including portions		
of gardens, to allow road	Identify areas for improvements to local spaces and urban centres, including	
widening works	landscaping, seating and public realm enhancements.	
There will be some reduction	Alternative parking provision will be considered, where feasible and	
in on-street parking	appropriate.	
Some trees will require to be	Put in place a comprehensive tree replanting programme. Mature or semi-	
removed	mature ready-grown trees to be considered and planted as close to original	
	locations as possible.	
Traffic movements and road	Local access will be maintained for houses and businesses. Rerouting of traffic	
works	will be supported by signage, markings and traffic calming measures.	

Sustainable Transport Corridors – Key Facts

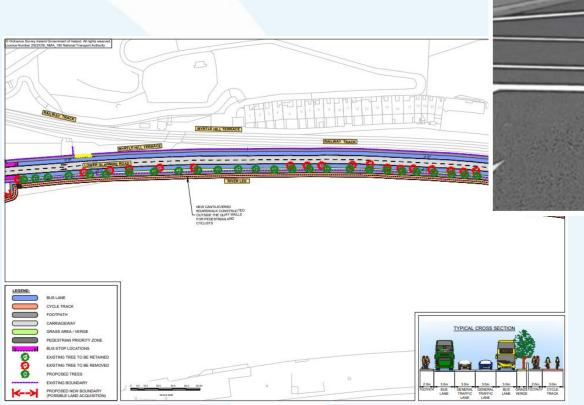
- 93 km of bus lanes or other bus priority along the 12 corridors providing faster, more punctual and more reliable bus services
- 112 km of safe cycle facilities (one direction) delivering 56 km of the Cork cycle networks across key routes
- Major investment in public realm and enhanced streetscapes
- Potential impacts of current designs:
 - Small acquisitions from 993 gardens (number may reduce following design development and community dialogue)
 - 1,338 trees to be removed (comprehensive replacement planting programme to be in place)
 - 1,040 on-street parking spaces to be removed (partial replacement possible in some locations)



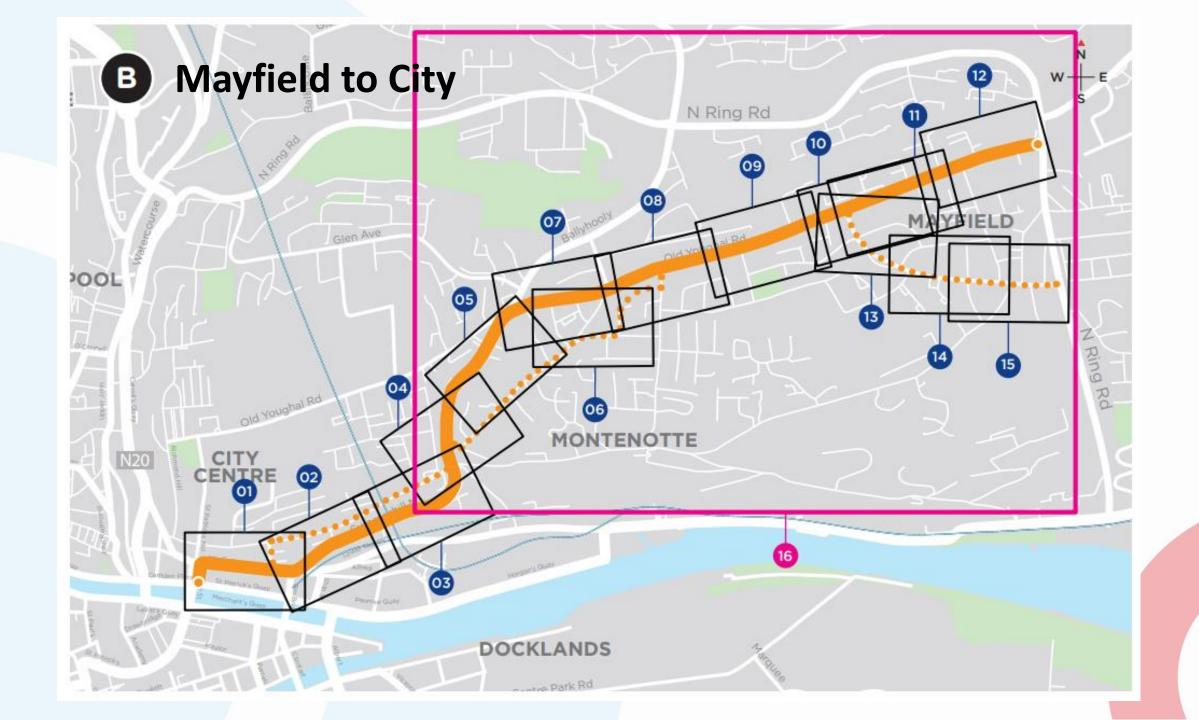


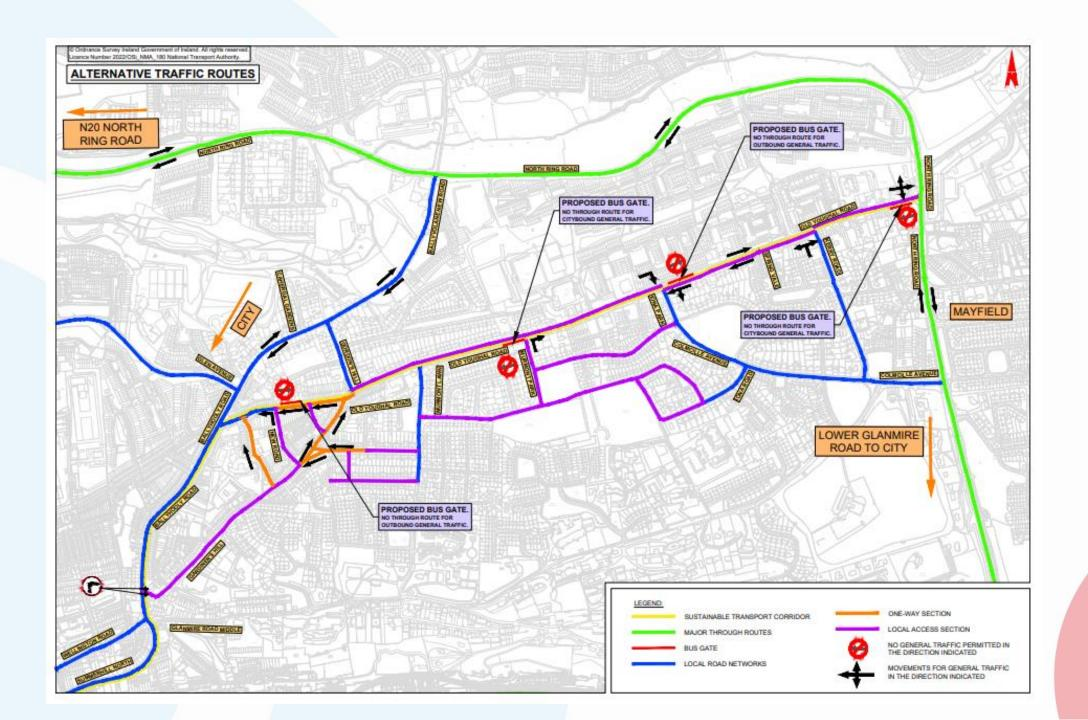


Lower Glanmire Road

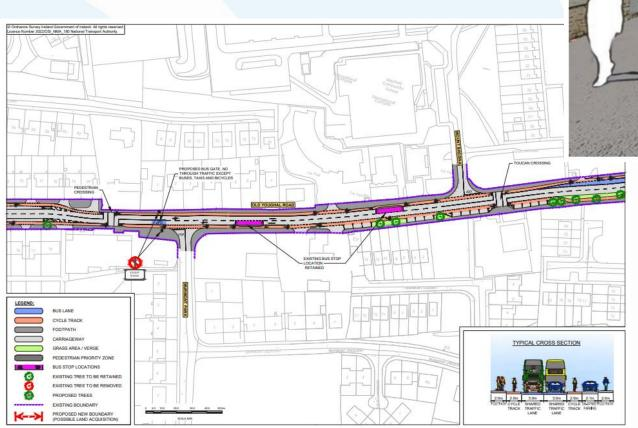




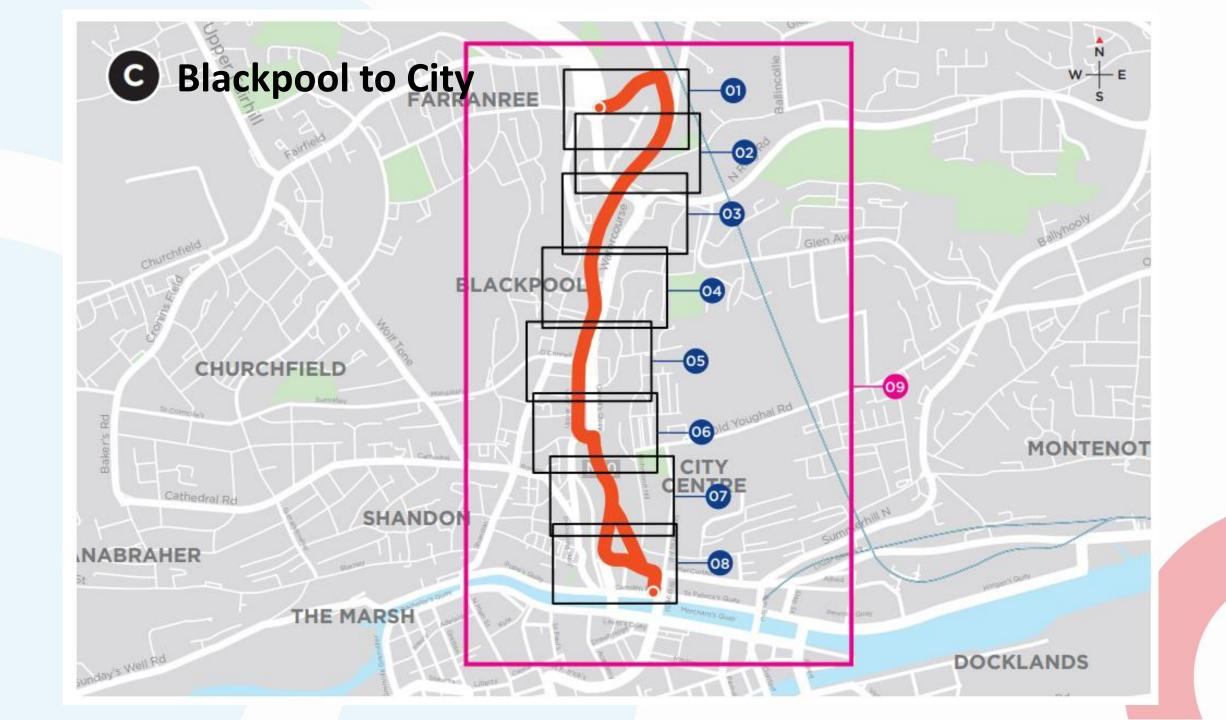


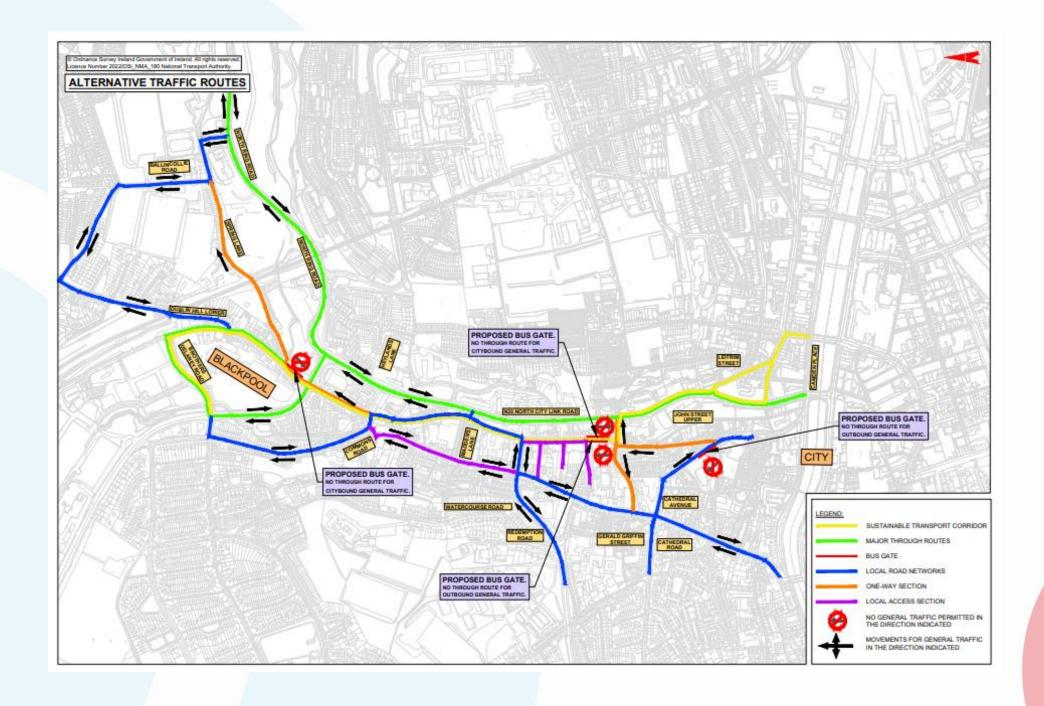


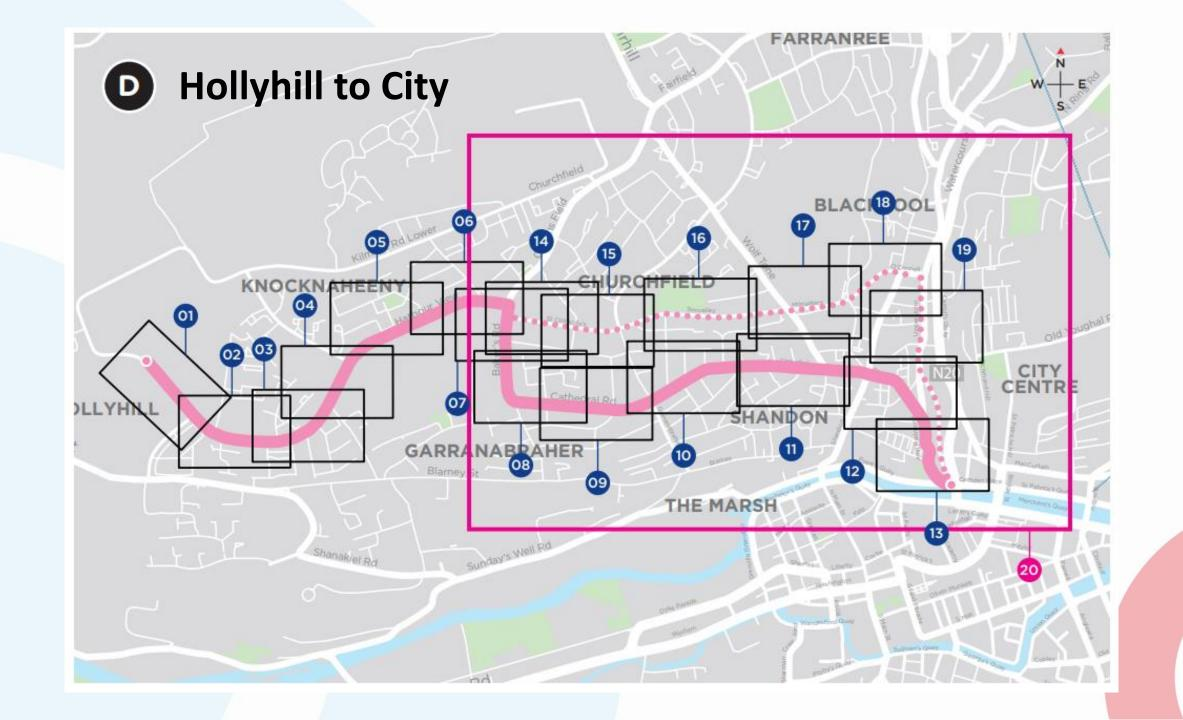
Old Youghal Road

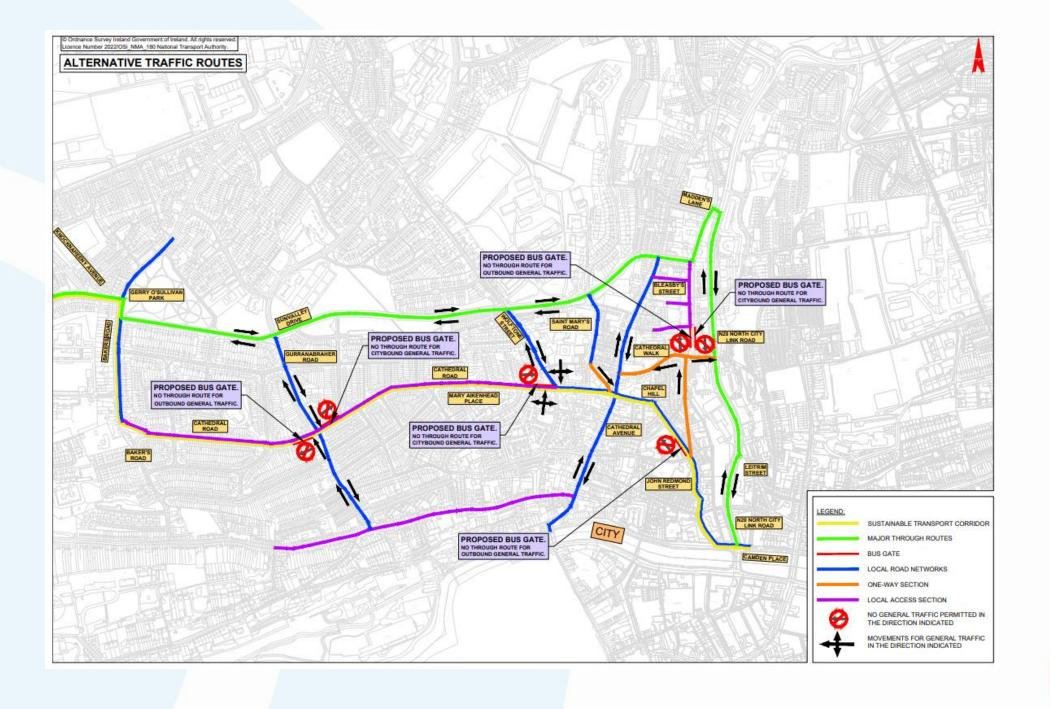
















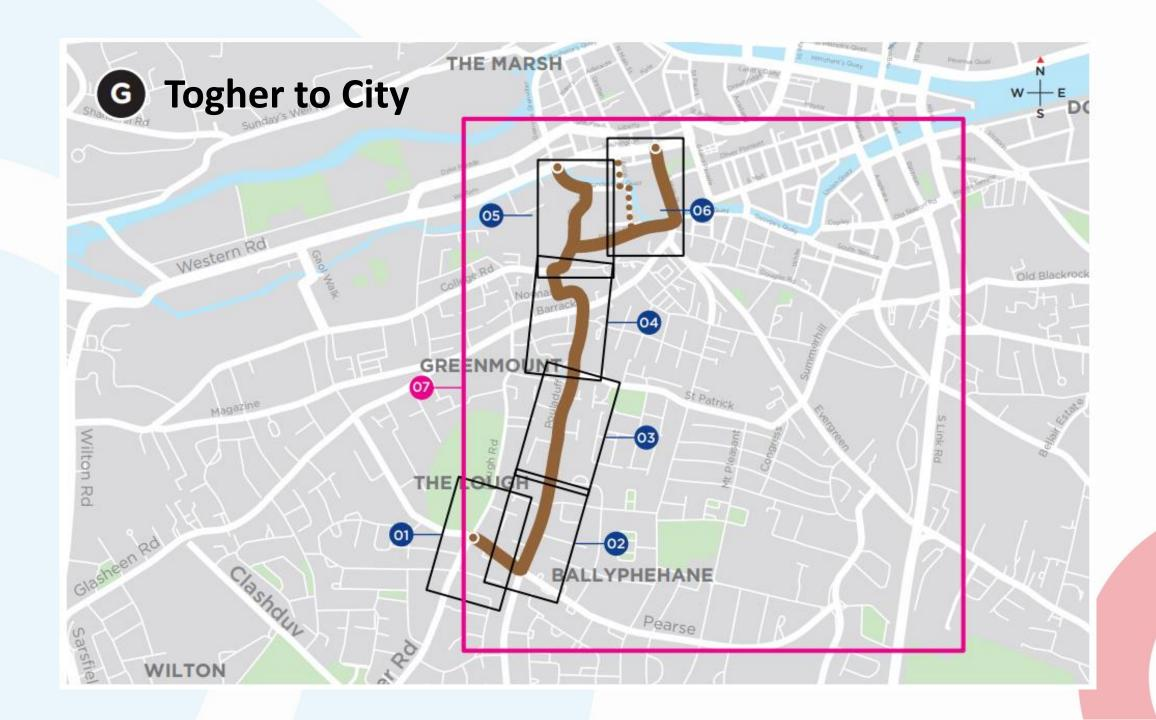
Ballincollig Centre

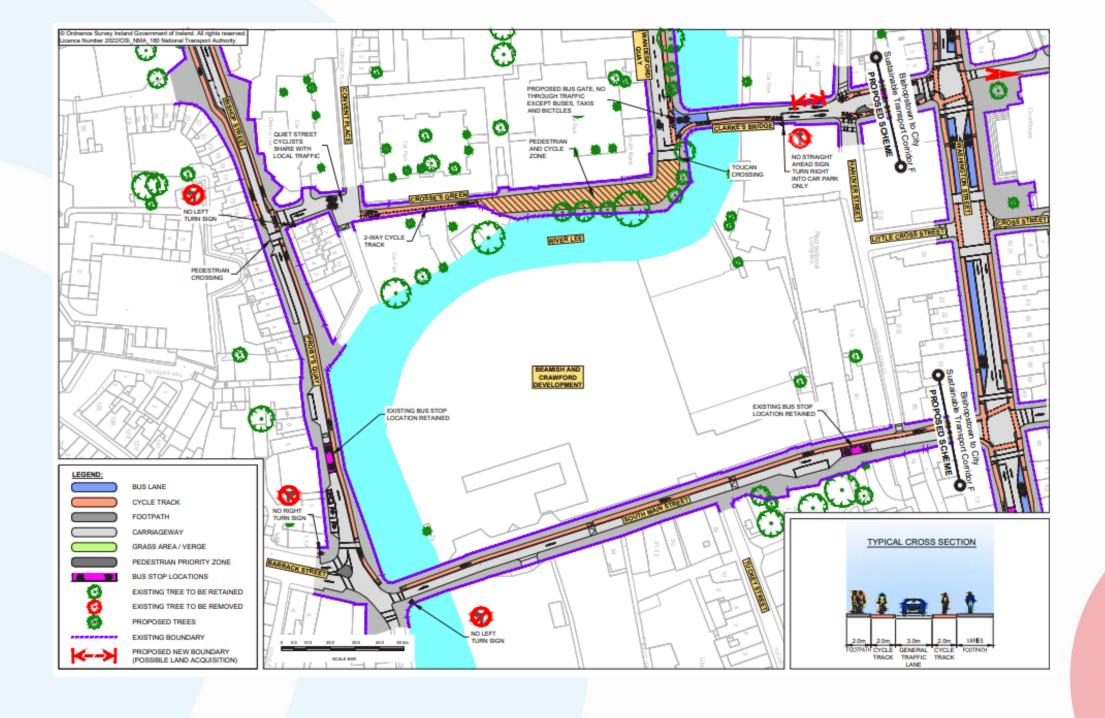


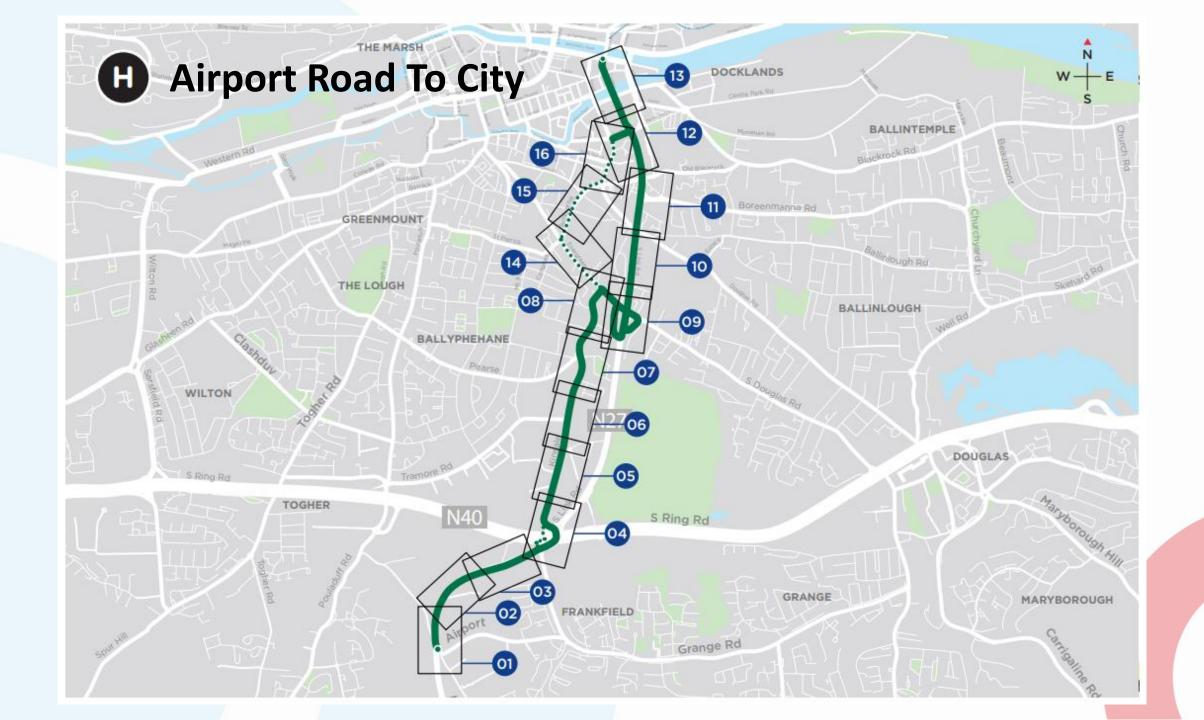






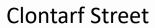


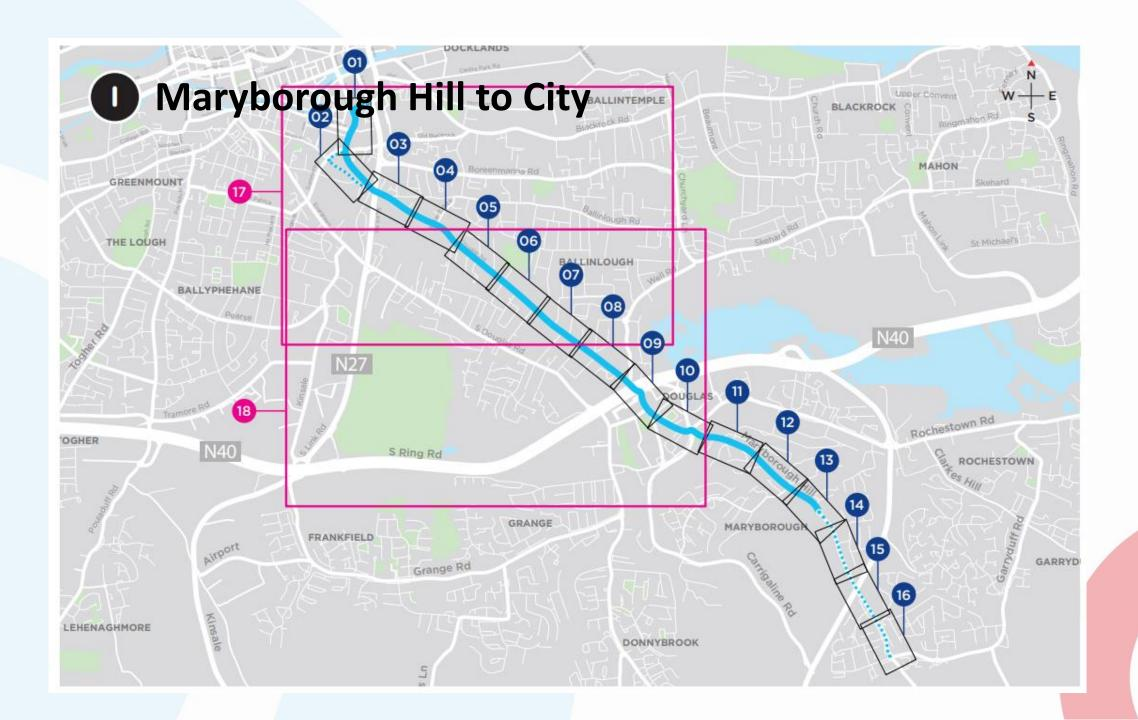




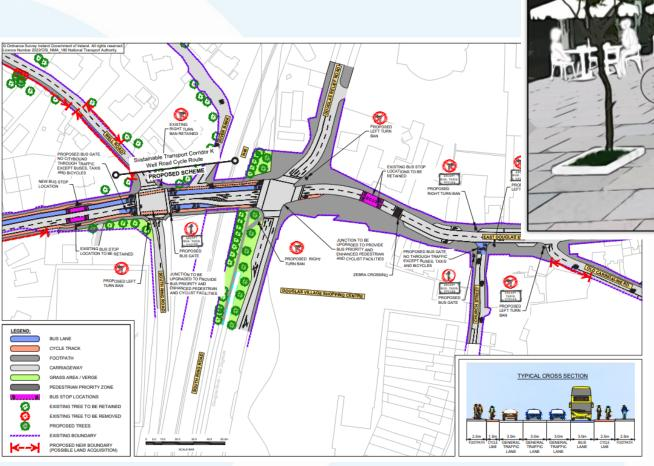
Curragh Road



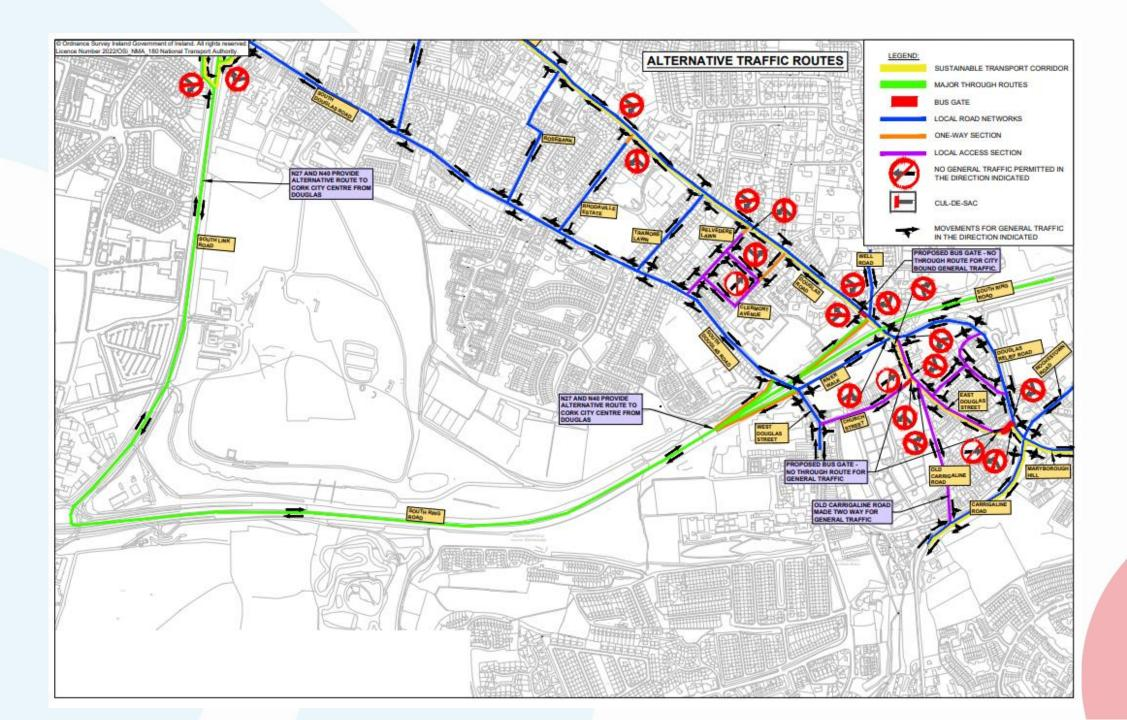


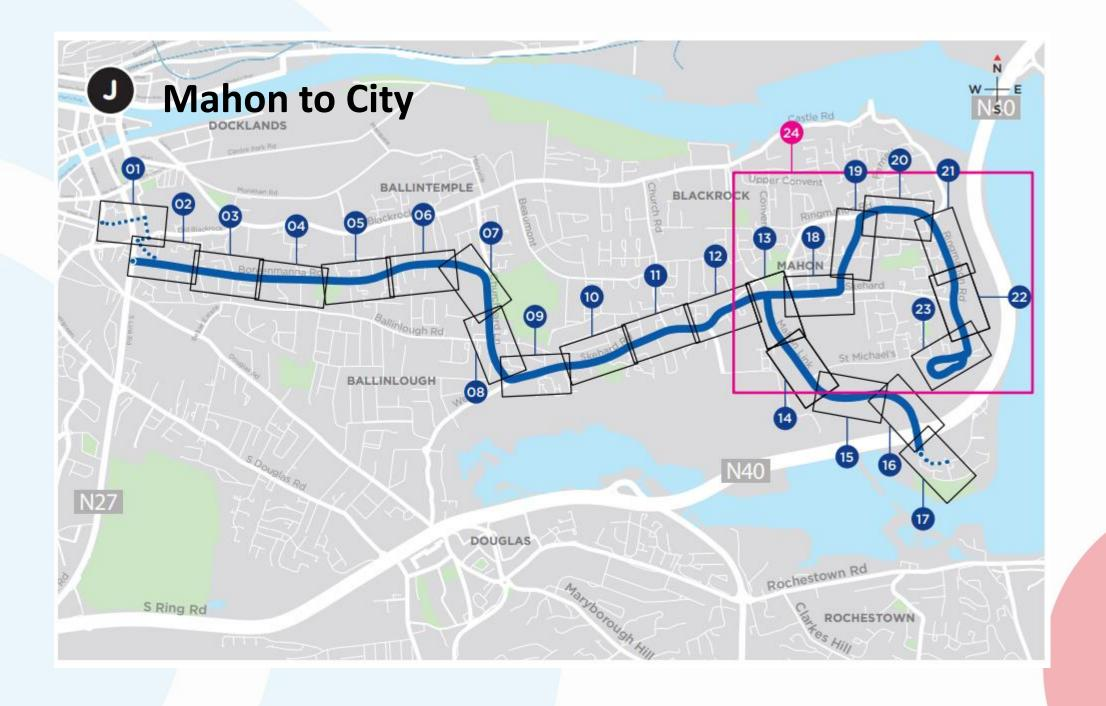


Douglas Street East





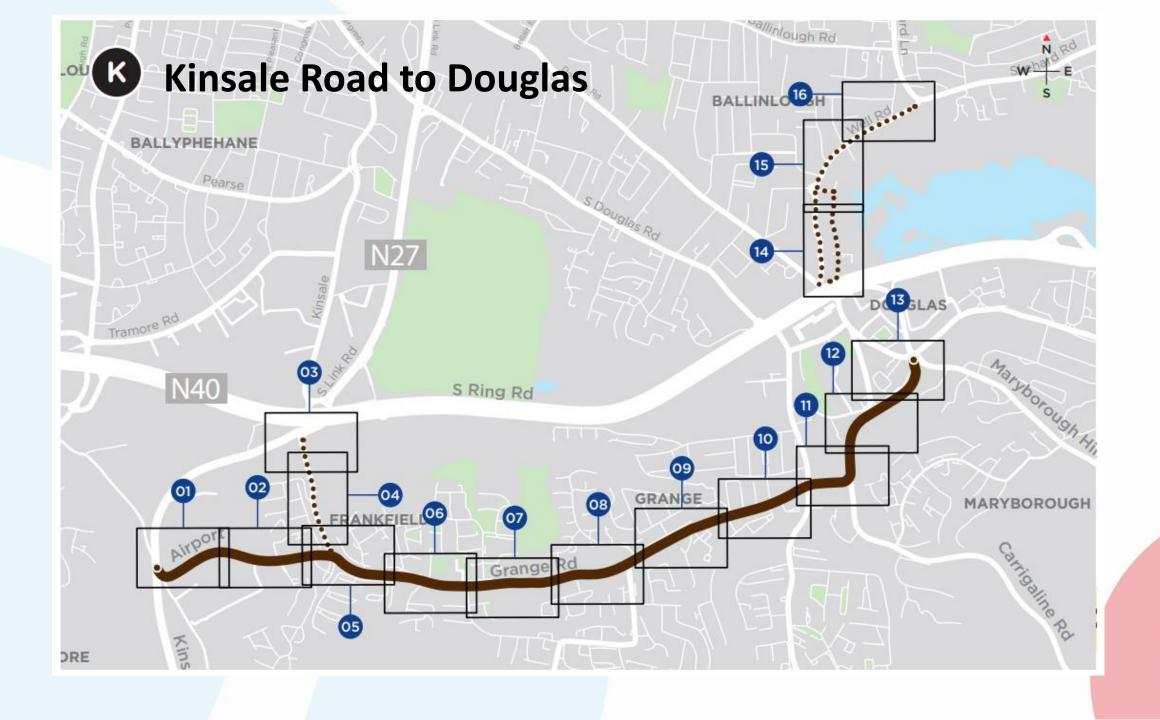




Avenue De Rennes

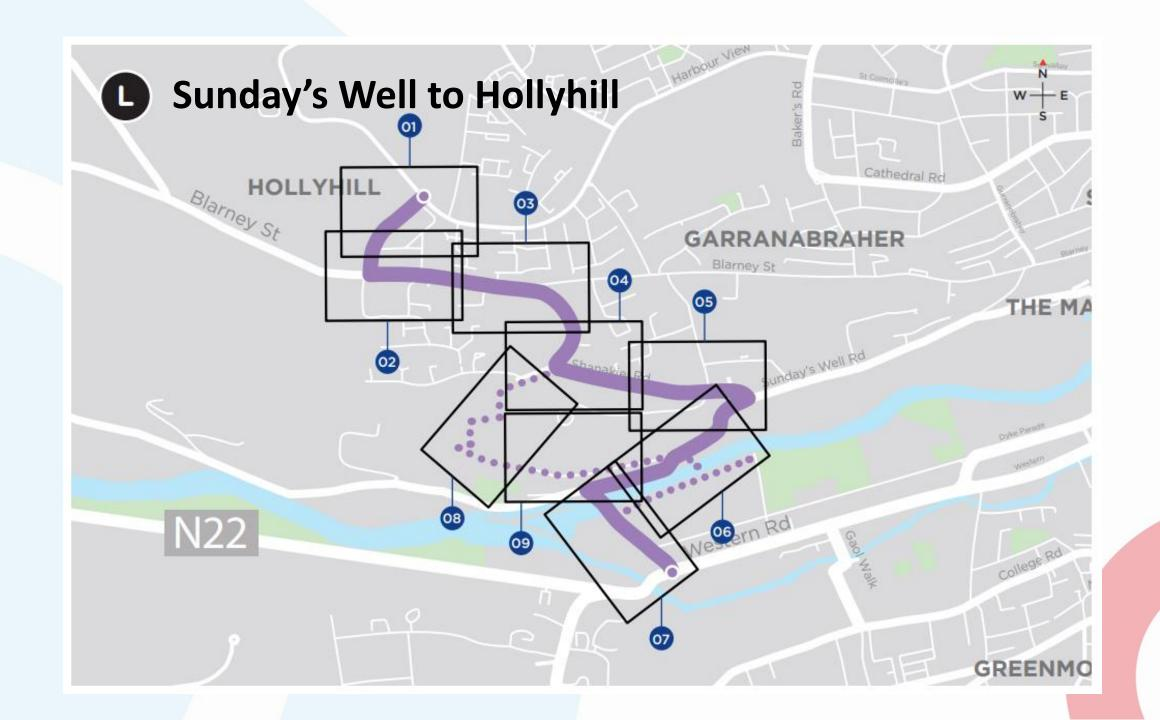


Boreenmanna Road



Carrigaline Road





Blarney Road

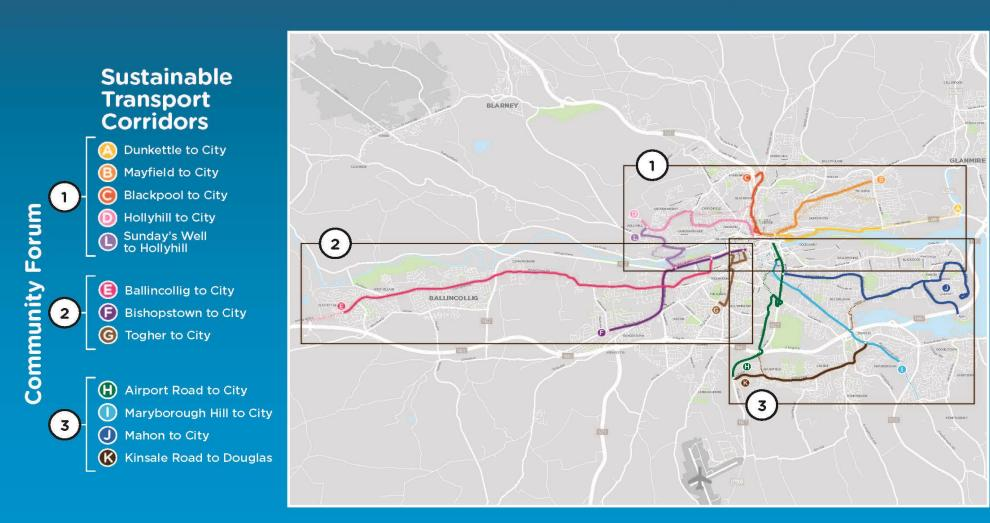




Community Forums

- The NTA is fully committed to working with all interested parties in the development of the Sustainable Transport Corridors. As part of this process we will be establishing Community Forums for the corridors.
- Membership of each forum will comprise of two representatives from each resident and community association, disability and special interest groups and business organisations on the corridors, along with local public representatives.
- It is intended that the Community Forums will facilitate a two-way dialogue process with representatives of communities / groups in relation to the Sustainable Transport Corridors proposals.
- The Community Forums will be established during the initial round of public consultation and will continue throughout all rounds. Independent Chairs will be appointed to Chair each Forum.
- Forum events will start during August dates and arrangements will be advertised on the BusConnects website in the coming weeks.
- Groups can email <u>corkstc@busconnects.ie</u> to register interest.

BusConnects Cork - Community Forums



Public Consultation and How to have your say

- 12 Sustainable Transport Corridor Individual brochures to view and download are available on www.busconnects.ie/cork
- Online submissions portal for feedback on <u>www.busconnects.ie/cork</u>
- General queries to <u>Corkstc@busconnects.ie</u>
- Public Advertising Campaign across print, radio, digital on bus and outdoor
- Public Consultation will run from 30th June until Friday 9th September
- Public Information Events:

	Sustainable Transport Corridor (STC)	Location	Dates
			Tue 19th July 2pm -
			7pm
	E - Ballincollig to City		Wed 20th July 9am –
West	F - Bishopstown to City	Oriel House Hotel, Ballincollig, Cork,	2pm
Cork		Ireland, P31 DY93	
	A - Dunkettle to City		Mon 25th July 2pm -
	B - Mayfield to City		7 pm
	C - Blackpool to City		
North	D - Hollyhill to City	Silversprings Hotel, Tivoli, Cork,	Tue 26th July 9am-
Cork	L - Sunday's Well to Hollyhill	Ireland, T23 E244	2pm
	G - Togher to City		Wed 27 th July 2pm -
	H - Airport Road to City		′ '
South	I - Maryborough Hill to City	Nemo Rangers GAA Club, Mount	7pm
East	J - Mahon to City	Vernon Cres, Ballinlough, Cork, T12	Thur 28th July 9am –
Cork	K - Kinsale Road to Douglas	R2PC	2pm

QUESTIONS